## Mountain Skills

**Grid Reference** 

## Step by step

1. Find the letter.

2. Find the numbers

Across

Top

**A**longside

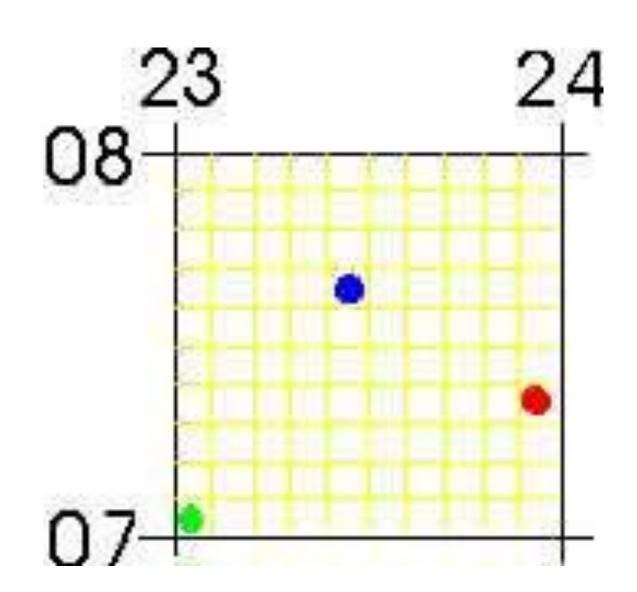
**S**ide

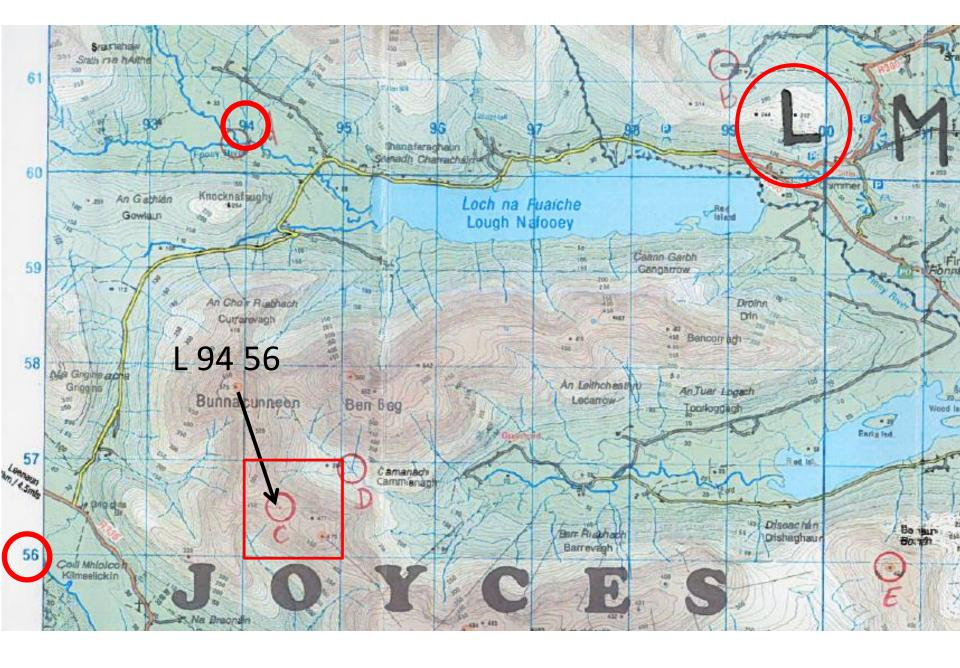
A 4 fig grid ref is...?

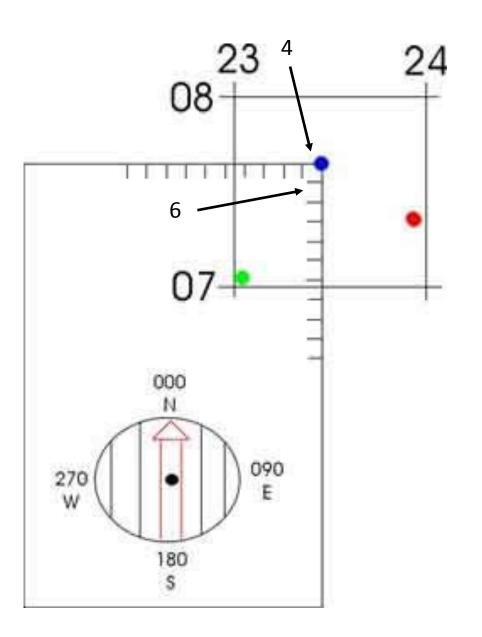
The 2 numbers of the box you are in.

A 6 fig grid ref is...?

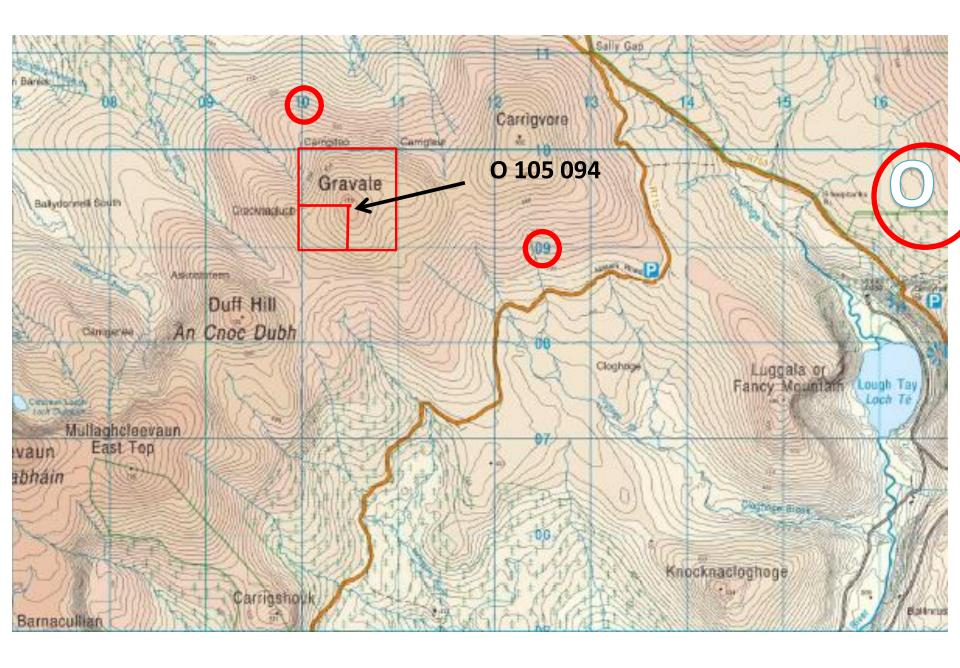
Those two numbers plus your position in the box.







234 076



## The 5 D's

- Distance How far away is it?
- Direction North? Southeast? Exact bearing...
- Duration Calculate time it will take (don't forget about contours.
- Description what should happen the land on the leg? Up, down, what features will there be
- Destination What feature are you looking for?

